
#### Wānaka Upper Clutha Community Board

**PROJECT: Water Sports Car Park, Wānaka** 

DATE: Thursday 21 November 2024 PRESENTED BY: Maddy Dowman







**Objective:** Manage congestion and improve functionality within available budget (\$10-15K)

 Direction on preferred options to limit/reduce parking through small improvements to the car park

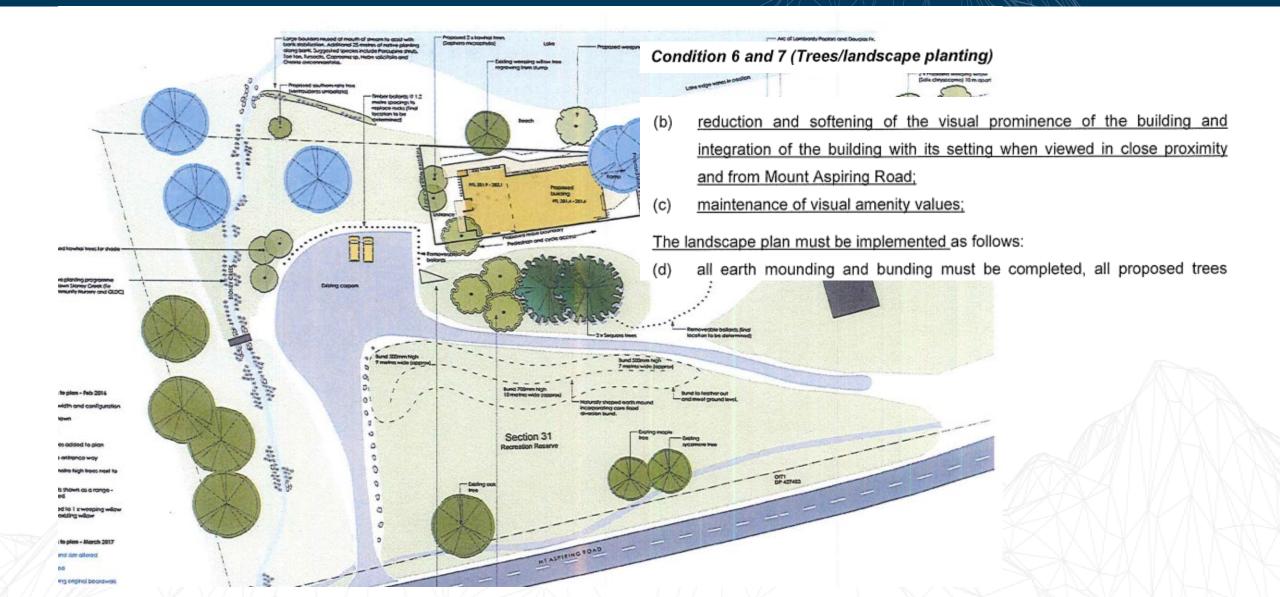
### **BACKGROUND/CONSIDERATIONS**



- 'Active travel' through the site has been the priority for recent capital spend
- Bridge & track construction and initial small car park works (directional arrows & give-way sign) complete
- Quarterly Parks update Sept 2024, further direction from WUCCB to carry out additional small improvements to manage congestion & improve functionality
- Small surplus available from project budget (\$10-15K)
- Explored possibility to shift earth mound..

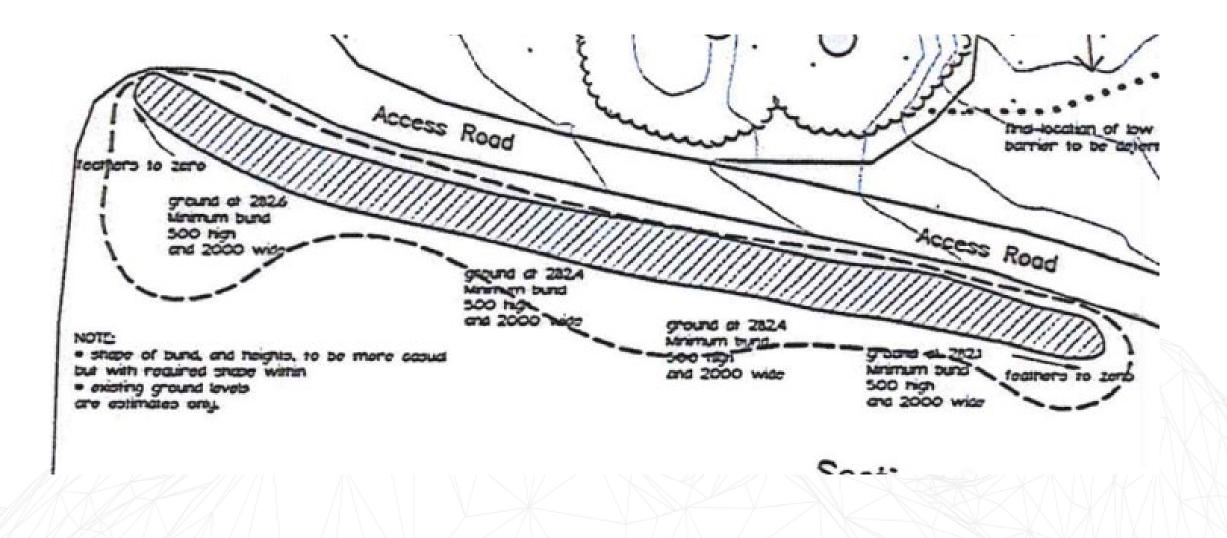
## CONSTRAINT: ENVIRONMENT COURT DECISION 2017 (RM150679) QUEENSTOWN LAKES DISTRICT





#### **ENVIRONMENT COURT DECISION 2017**





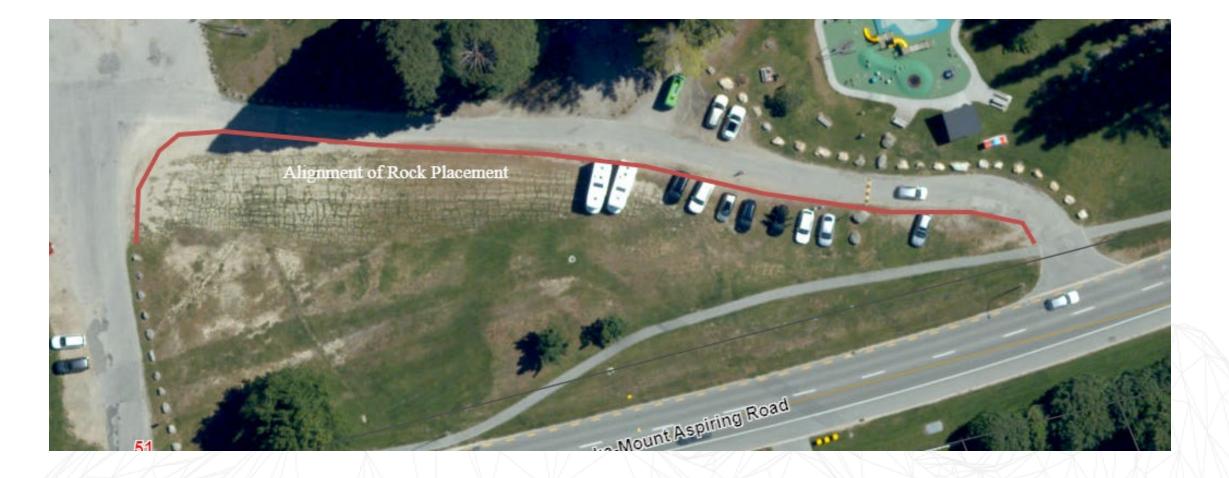




- Define car parking area by placing large rocks alongside 'through-road'/green space boundary to <u>prevent</u> vehicles parking on reserve and earth mound
- Other options considered: bollards & fencing
  - Potential for re-occurring damage to posts
  - Costs for tree protection management (2x protected sequoia trees)
    - Consistency for current management







## **ROCK PLACEMENT : CONSIDERATIONS**



- There is no available budget to restore the currently compacted dirt mount to grass or planting
- Vehicles likely to access reserve from Mt Aspiring Rd during peak periods (A&P Show)

Direction:

- 1. Allow informal parking on earth mound/green space?
- 2. Do no allow informal parking on earth mound/green space through the placement of large rocks?





- **1.** Line paint <u>without provision</u> for a bus park *(approx. 25 spaces, incl 1x accessible and 3x campervan parks)*
- **2.** Line paint <u>with provision</u> for bus park *(reduces available space for car parking number of parks TBC)*
- **3.** Do no line paint, maintain informal use

#### **LINE PAINTING**





### LINE PAINTING CONSIDERATIONS



- Signage + Enforcement required for line painting
- Parking restrictions likely to be required (e.g. bus park)
- The above requires internal process for approval at a later date (2025)
- Bus park limited to 1 safe location only parallel to Stoney Creek
- Line painting unable take place until early 2025
- Possibility to paint road boundary lines, budget dependant
- With the absence of design, there is value in informality trade problems for problems





- Recommend placement of rocks to limit parking capacity
- Recommend no line painting as likely to create subsequent challenges





# DISCUSSION/QUESTIONS/DECISION

