

Filename: C:12dS\data\QTSVR01\Q4115 - Skyline Queenstown Redevelopment_208\5 - Drawings\1 - DWG\04 - Rehab Areas\Q4115-7-6-2 Debris RC Layouts.dw



LEGEND

_		-
	_	

5m DESIGN CONTOURS 1m DESIGN CONTOURS EXISTING TRACKS PROPOSED ACCESS BOUNDARY EASEMENTS CATCH FENCE FILL AREA



QUEENSTOWN 1092 Frankton Road Frankton Queenstown 9300

T +64 (3) 441 4715 E queenst

© COPYRIGHT. This drawing, content and design remains the property of Paterson Pitts Limited Partnership and may not be reproduced in part or full or altered without the written permission of Paterson Pitts Limited Partnership. This drawing and its content shall only be used for the purpose for which it is intended. No liability shall be accepted by Paterson Pitts Limited Partnership for its unauthorised use.

Client & Location:

SKYLINE ENTERPRISES LIMITED QLDC BEN LOMOND **RECREATION RESERVE**

Purpose & Drawing Title:

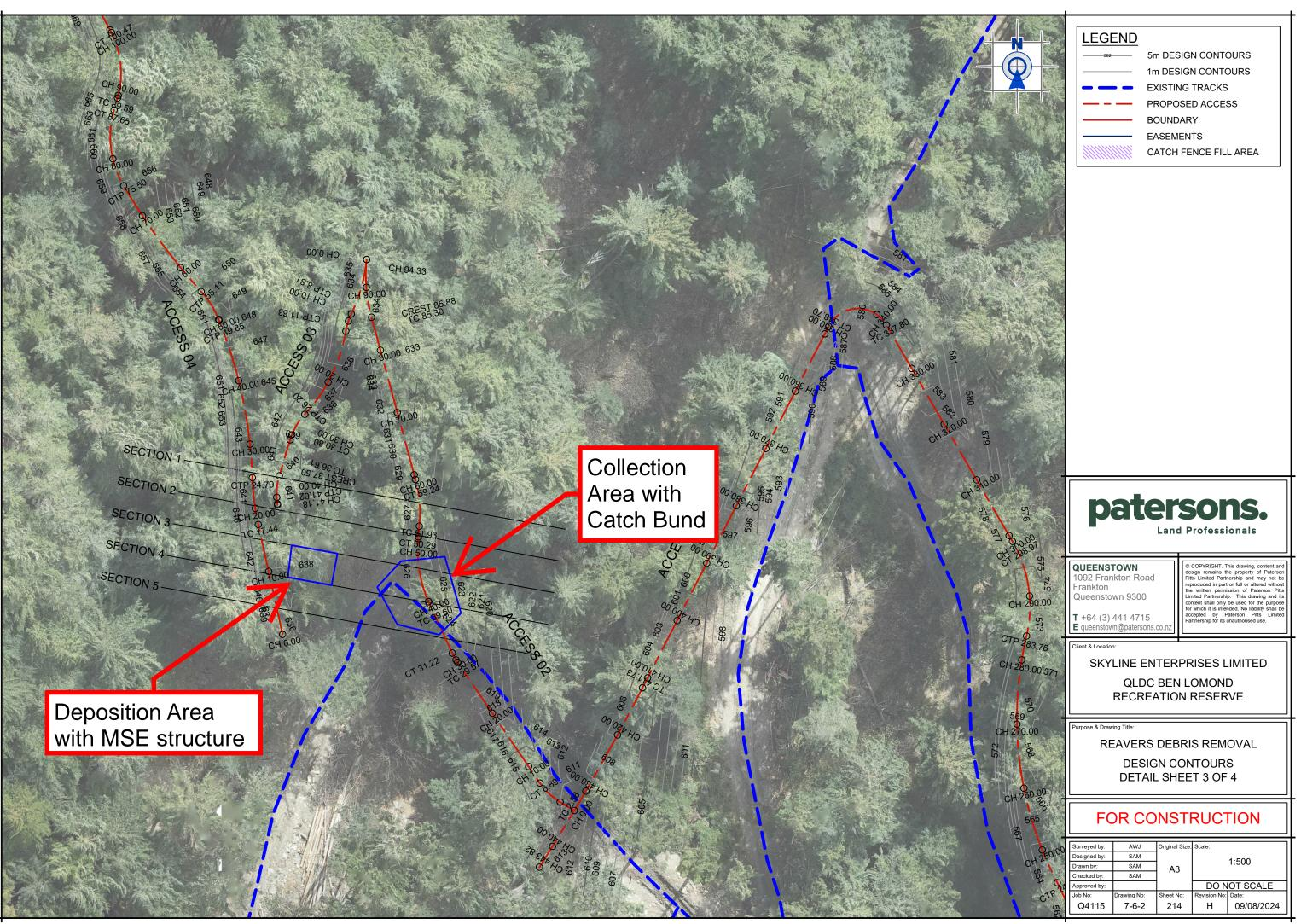
REAVERS DEBRIS REMOVAL

DESIGN CONTOURS DETAIL SHEET 2 OF 4

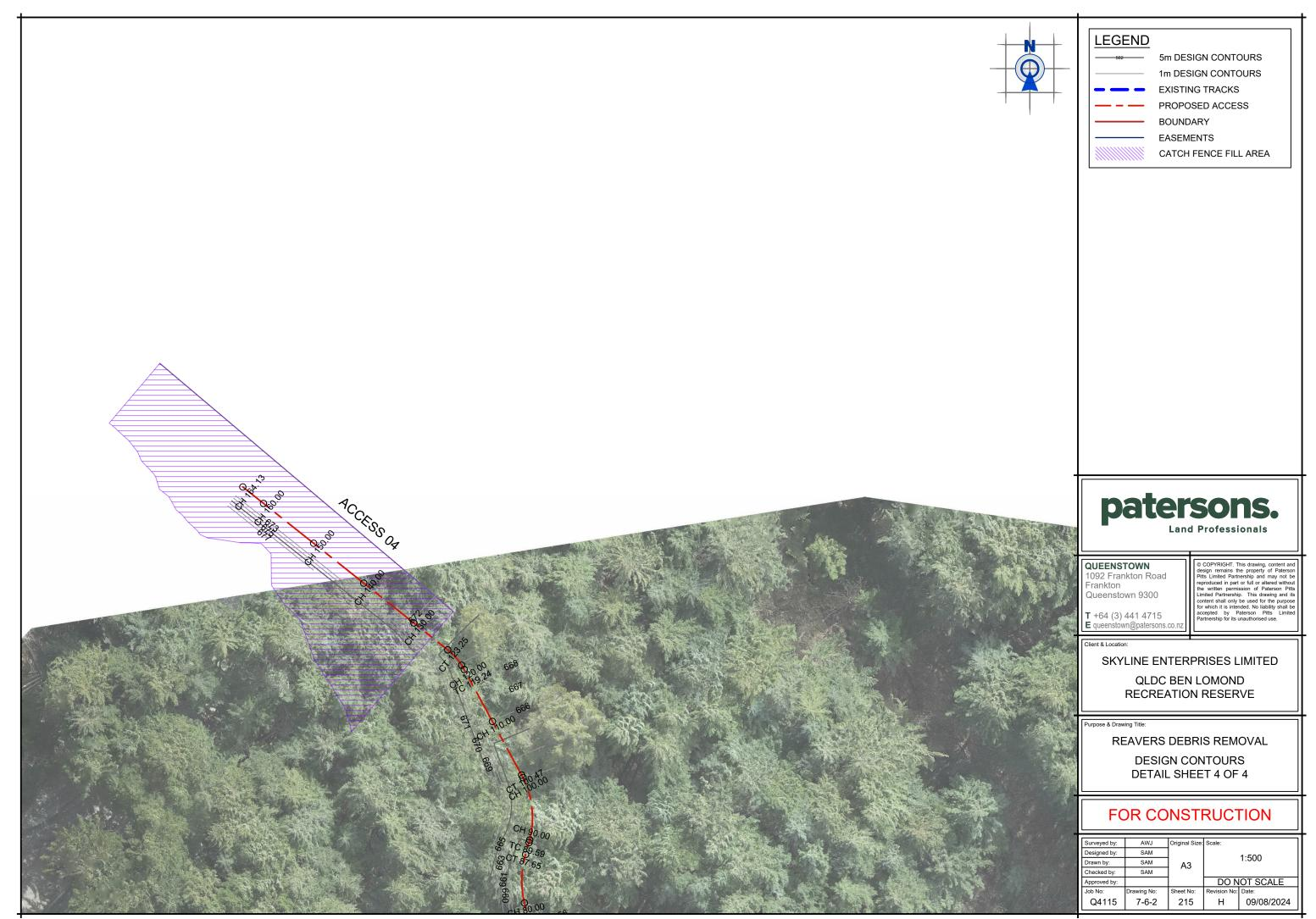
FOR CONSTRUCTION

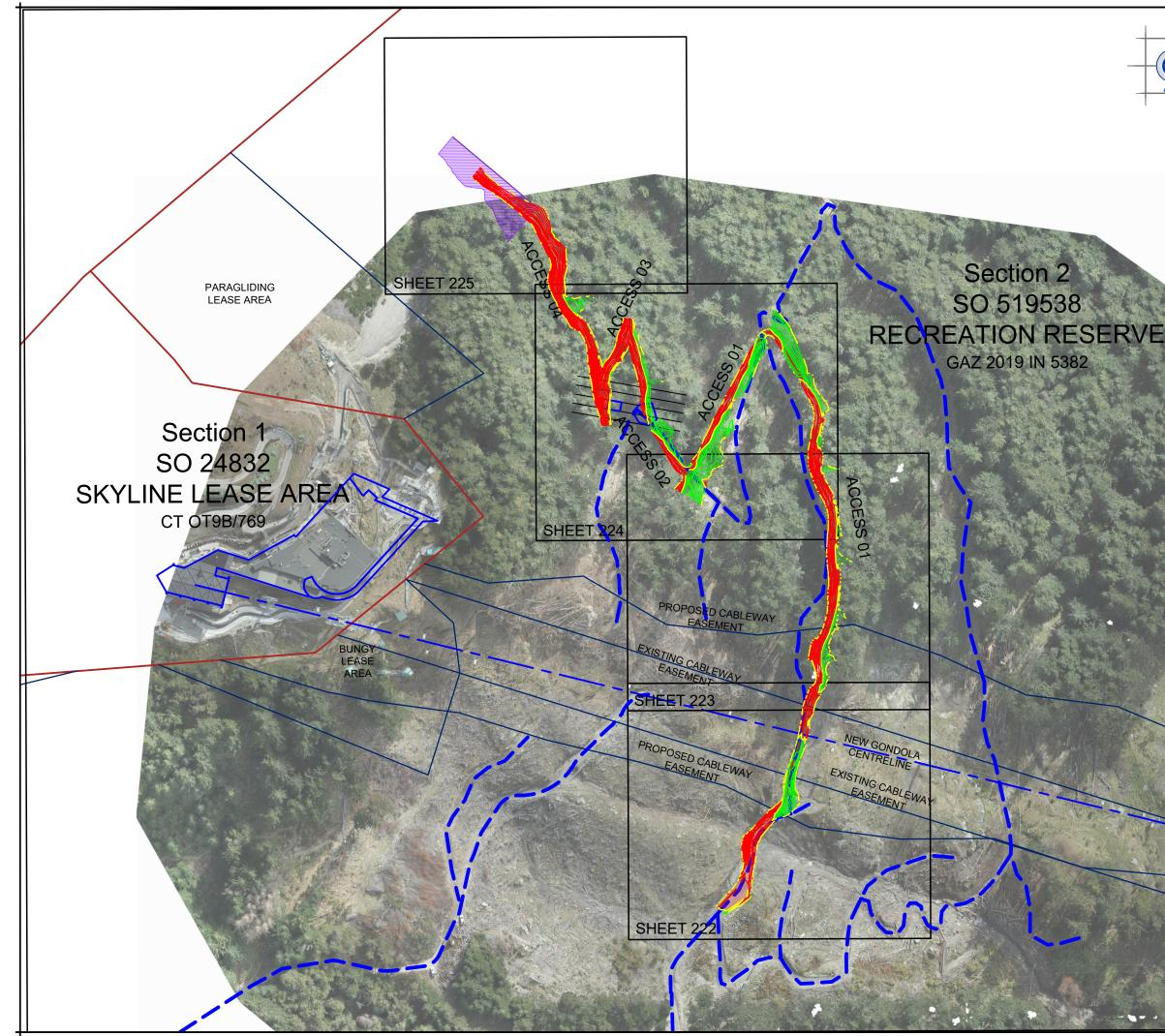
Surveyed by:	AWJ	Original Size:	Scale:	
Designed by:	SAM		1:500 DO NOT SCALE	
Drawn by:	SAM	A3		
Checked by:	SAM			
Approved by:				
Job No:	Drawing No:	Sheet No:	Revision No:	Date:
Q4115	7-6-2	213	Н	09/08/2024

Filename: C:112dS\data\QTSVR01\Q4115 - Skyline Queenstown Redevelopment_208\5 - Drawings\1 - DWG\04 - Rehab Areas\Q4115-7-6-2 Debris RC Layouts.dwg



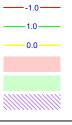
: C:112dS\data\QTSVR01\Q4115 - Skyline Queenstown Redevelopment_208\5 - Drawings\1 - DWG\04 - Rehab Areas\Q4115-7-6-2 Debris RC Layouts.







LEGEND



CUT DEPTH CONTOUR FILL DEPTH CONTOUR ZERO CUT/FILL CONTOUR PROPOSED CUT AREA PROPOSED FILL AREA CATCH FENCE FILL AREA

EARTHWORKS QUANTITIES

UPGRADE EXISTING TRACKS	
CUT	2280 m³
FILL	1470 m³
EXCESS STOCKPILED	810 m³
TOTAL VOLUME	4560 m ³
TRACK AREA	1700 m ²
BUND AREA	640 m²
CUT BATTER	660 m²
FILL BATTER	1150 m²
TOTAL AREA	4150 m ²
MAXIMUM CUT DEPTH	6.5 m
MAXIMUM FILL DEPTH	5.0 m
CONSTRUCT NEW TRACKS	

CONSTRUCT NEW TRACKS FILL EXCESS STOCKPILED TOTAL VOLUME TRACK AREA BUND AREA CUT BATTER FILL BATTER TOTAL AREA MAXIMUM CUT DEPTH MAXIMUM FILL DEPTH

2840 m³ 40 m³ 2800 m³ 5680 m³ 640 m² 130 m² 695 m² 80 m² 1545 m² 7.0 m 3.0 m



QUEENSTOWN 1092 Frankton Road Frankton Queenstown 9300

T +64 (3) 441 4715

design remains the property of Pitts Limited Partnership and n uced in part or full or he written per on of Pater Limited Partnership. This drawing and its content shall only be used for the purpose for which it is intended. No liability shall be accepted by Paterson Pitts Limited

Client & Location

E queen

SKYLINE ENTERPRISES LIMITED QLDC BEN LOMOND **RECREATION RESERVE**

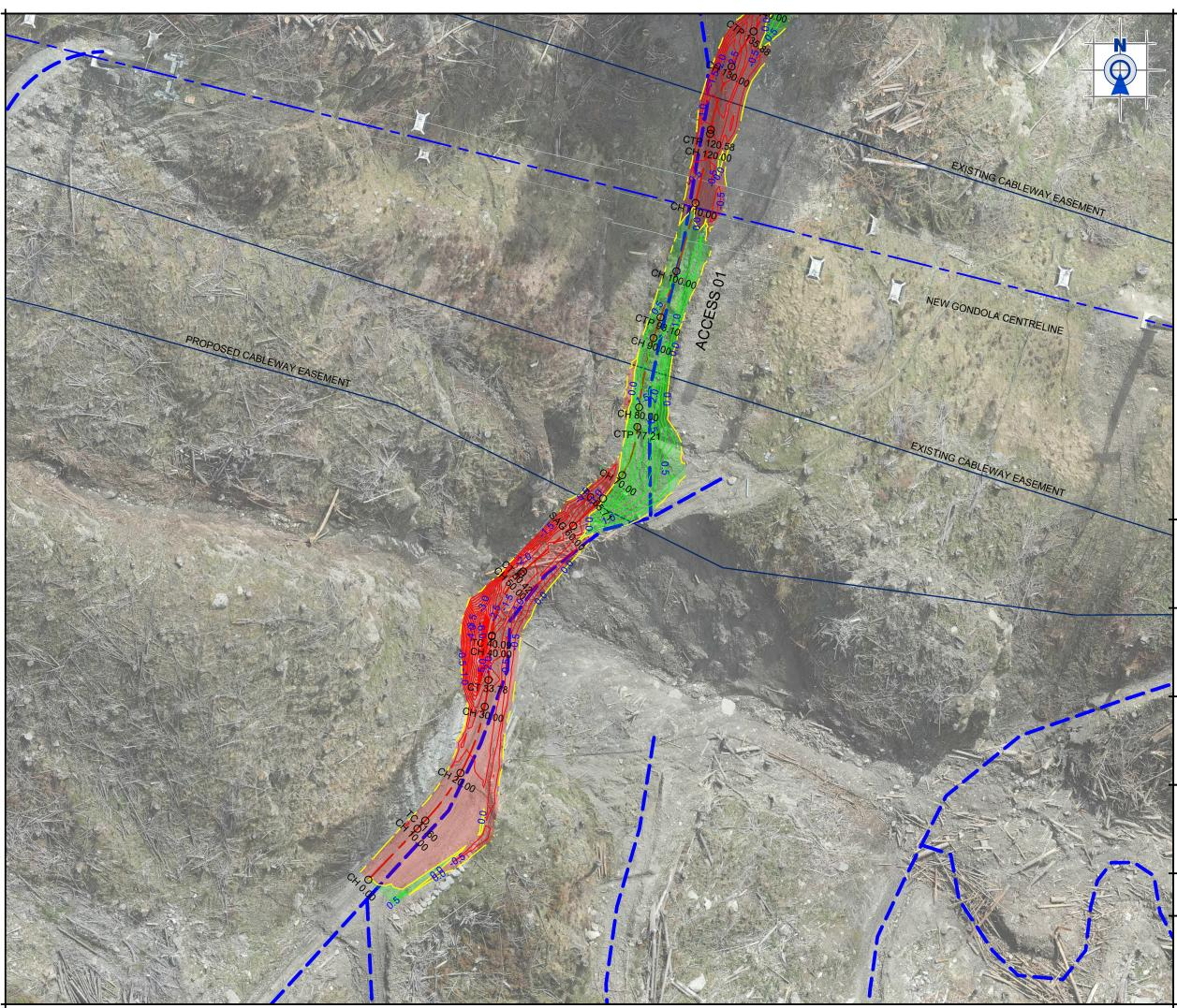
urpose & Drawing Title

REAVERS DEBRIS REMOVAL DEPTH CONTOURS OVERVIEW

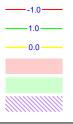
FOR CONSTRUCTION

Surveyed by:	AWJ	Original Size:	Scale:	
Designed by:	SAM		1:2000 DO NOT SCALE	
Drawn by:	SAM	A3		
Checked by:	SAM			
Approved by:				
Job No:	Drawing No:	Sheet No:	Revision No:	Date:
Q4115	7-6-2	221	Н	09/08/2024

Filename: C:\12dS\data\QTSVR01\Q4115 - Skyline Queenstown Redevelopment_208\5 - Drawings\1 - DWG\04 - Rehab Areas\Q4115-7-6-2 Debris RC Layouts.dw



LEGEND



CUT DEPTH CONTOUR FILL DEPTH CONTOUR ZERO CUT/FILL CONTOUR PROPOSED CUT AREA PROPOSED FILL AREA CATCH FENCE FILL AREA



QUEENSTOWN 1092 Frankton Road Frankton Queenstown 9300

T +64 (3) 441 4715 E aueen

design remains the property of Pitts Limited Partnership and may reproduced be set the written permission of Paterson Pitts the written permission of Paterson Pitts Limited Partnership. This drawing and its content shall only be used for the purpose for which its interded. No liability shall be accepted by Paterson Pitts Limited intervalithorised use. uced in part or full or al

Client & Location

SKYLINE ENTERPRISES LIMITED QLDC BEN LOMOND **RECREATION RESERVE**

Purpose & Drawing Title:

REAVERS DEBRIS REMOVAL DEPTH CONTOURS

DETAIL SHEET 1 OF 4

FOR CONSTRUCTION

Surveyed by:	AWJ	Original Size:	Scale:	
Designed by:	SAM		1:500 DO NOT SCALE	
Drawn by:	SAM	A3		
Checked by:	SAM	1.0		
Approved by:				
Job No:	Drawing No:	Sheet No:	Revision No:	Date:
Q4115	7-6-2	222	Н	09/08/2024

Filename: C:\12dS\data\QTSVR01\Q4115 - Skyline Queenstown Redevelopment_208\5 - Drawings\1 - DWG\04 - Rehab Areas\Q4115-7-6-2 Debris RC Layouts.dwg