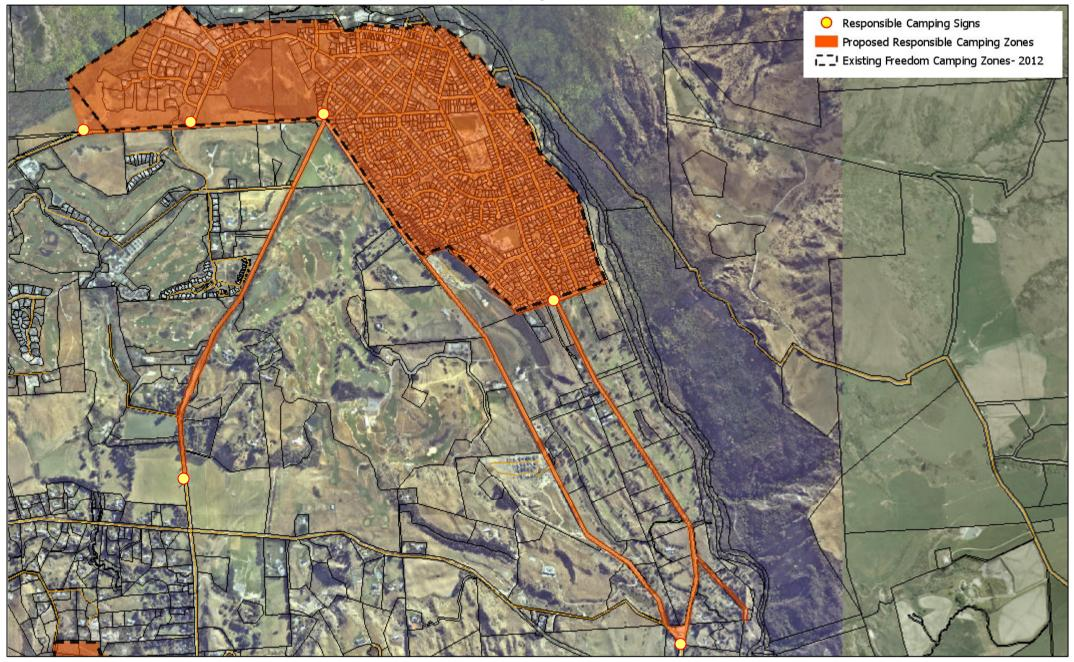
Responsible Camping Zones- Arrowtown

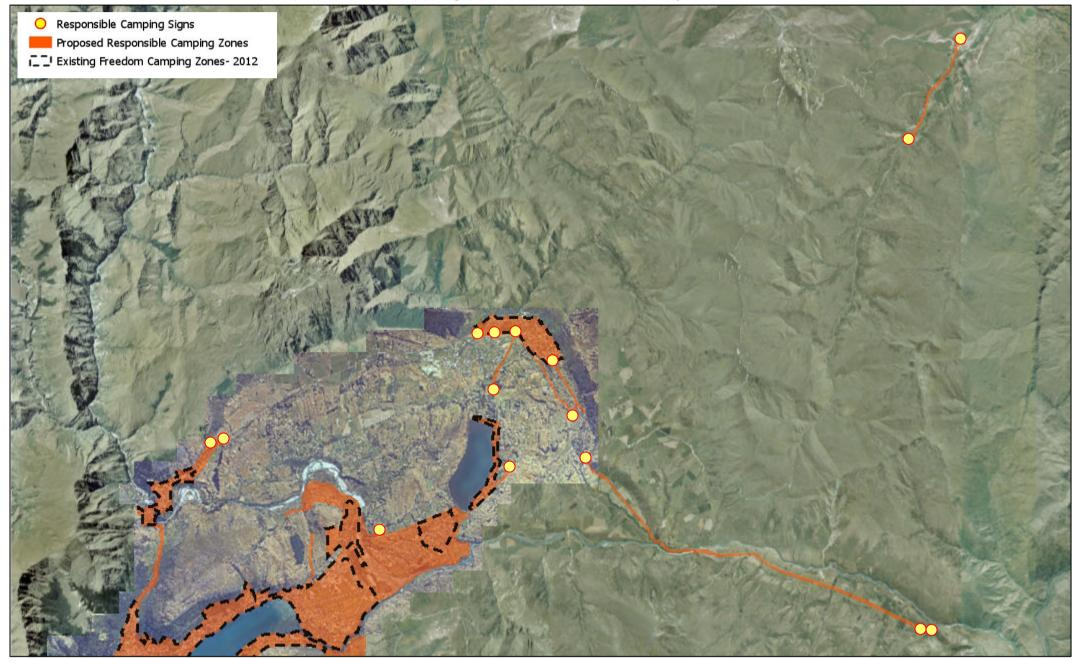


The information provided on this map is intended to be general information only. While considerable effort has been made to ensure that the information provided on this site is accurate, current and otherwise adequate in all respects. Queenstown Lakes District Council does not accept any responsibility for content and shall not be responsible for, and excludes all liability, with relation to any claims whatsoever arising from the use of this site and data held within.



2 km

Responsible Camping Zones- Cardona Valley and Gibbston



The information provided on this map is intended to be general information only. While considerable effort has been made to ensure that the information provided on this site is accurate, current and otherwise adequate in all respects. Queen stown Lakes District Council does not accept any responsibility for content and shall not be responsible for, and excludes all liability, with relation to any claims whatsoever arising from the use of this site and data held within.

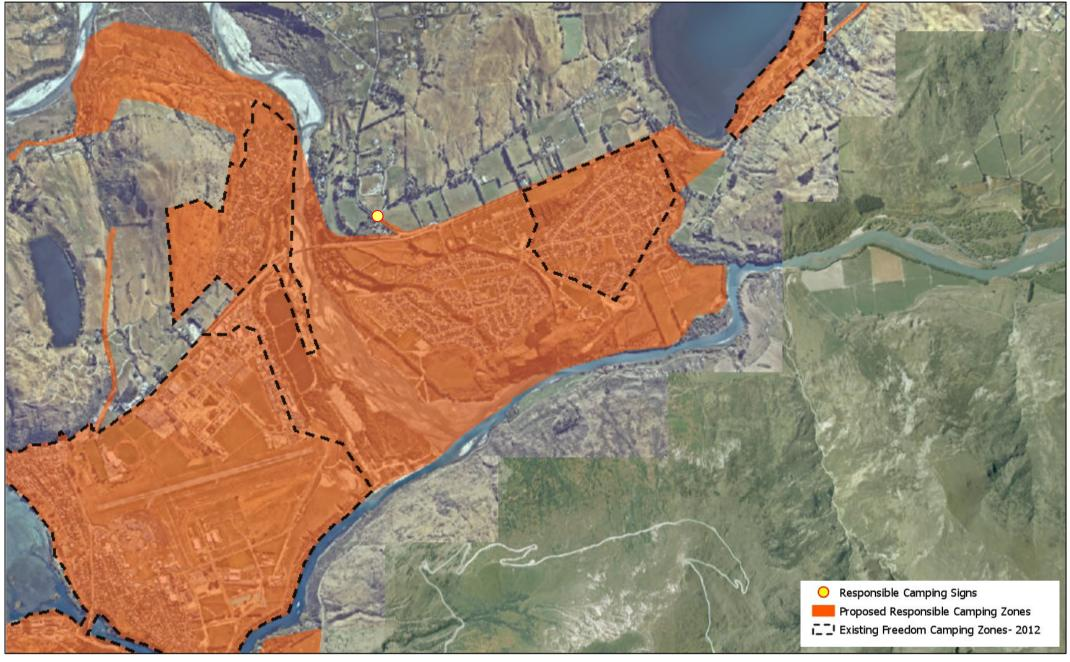


0 5 10 km

Map produced by Queenstown Lakes District Council's GIS viewer

Map date: 30/09/2019

Responsible Camping Zones- Frankton & Lake Hayes



The information provided on this map is intended to be general information only. While considerable effort has been made to ensure that the information provided on this site is accurate, current and otherwise adequate in all respects. Queen stown Lakes District Council does not accept any responsibility for content and shall not be responsible for, and excludes all liability, with relation to any claims whatsoever arising from the use of this site and data held within.



0 1.5 3 km

Map produced by Queenstown Lakes District Council's GIS viewer

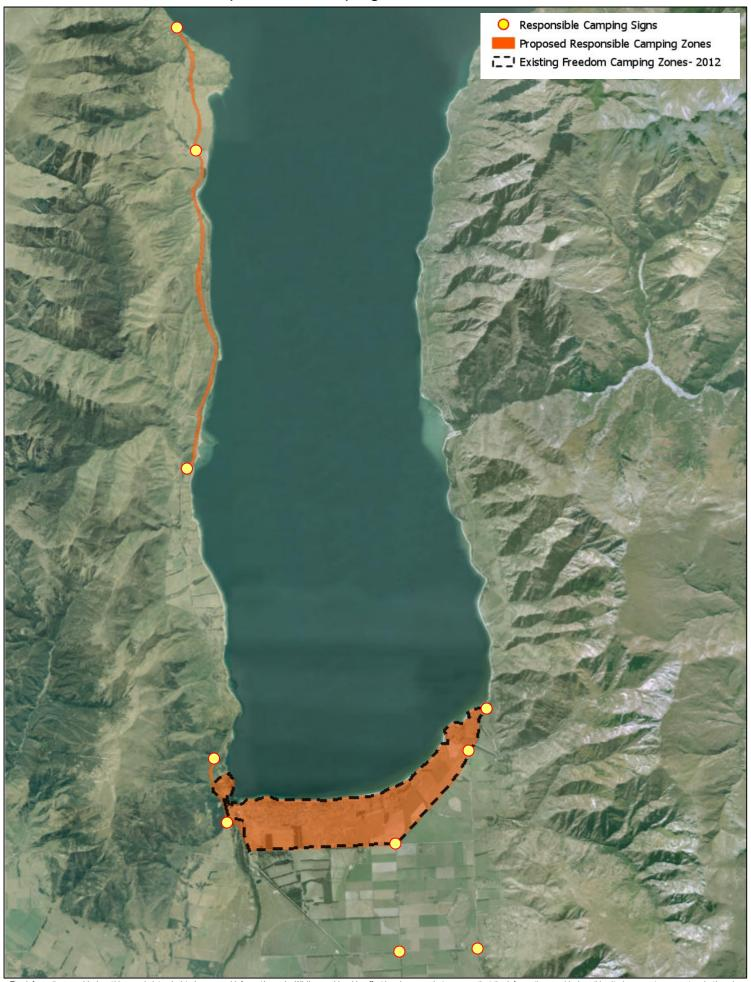
Responsible Camping Zones- Glenorchy-Queenstown Road



The information provided on this map is intended to be general information only. While considerable effort has been made to ensure that the information provided on this site is accurate, current and otherwing adequate in all respects, Queenstown Lakes District Council does not accept any responsibility for content and shall not be responsible for, and excludes all liability, with relation to any claims whatsoever arising from the use of this site and data held within.



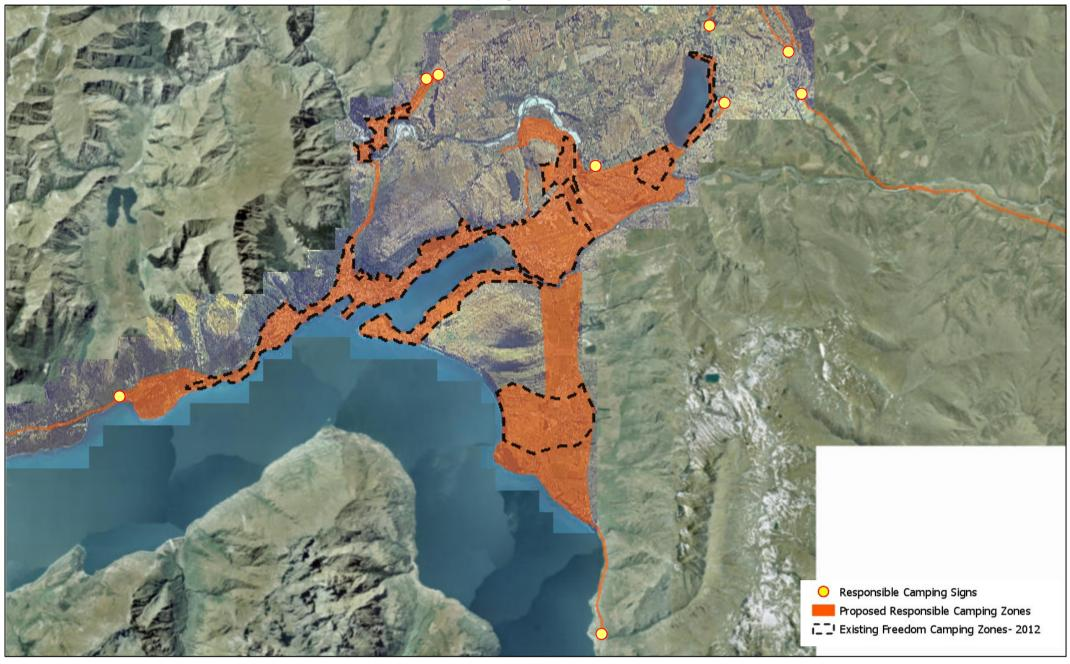
Responsible Camping Zones- Lake Hawea



The information provided on this map is intended to be general information only. While considerable effort has been made to ensure that the information provided on this site is accurate, current and otherwise adequate in all respects, Queenstown Lakes District Council does not accept any responsibility for content and shall not be responsible for, and excludes all liability, with relation to any claims whatsoever arising from the use of this site and data held within.



Responsible Camping Zones- Wakatipu Basin



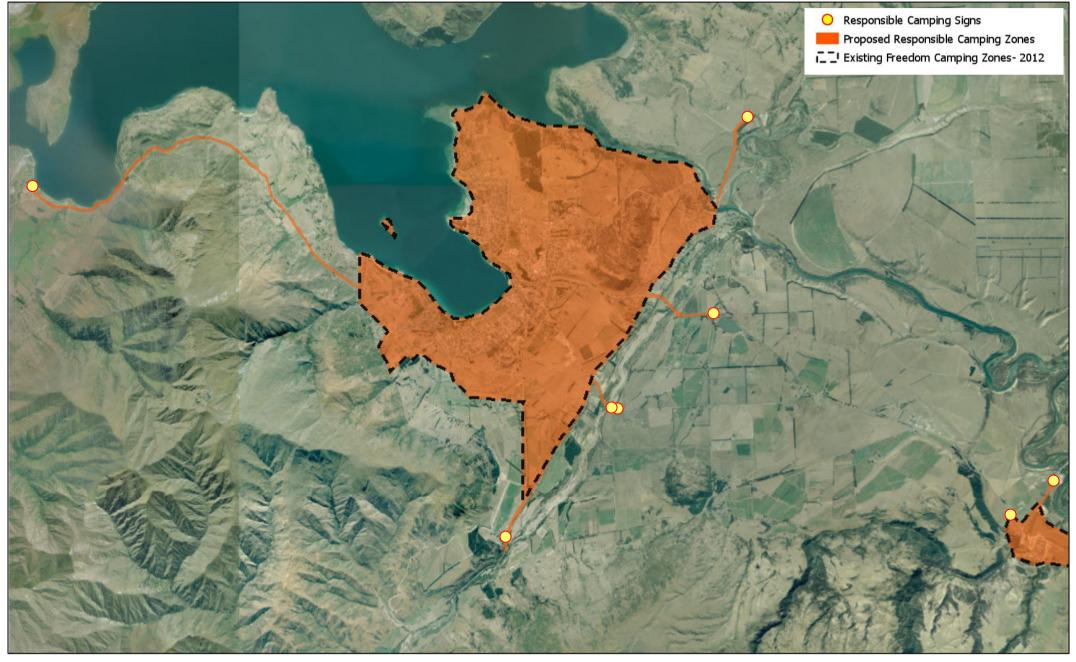
The information provided on this map is intended to be general information only. While considerable effort has been made to ensure that the information provided on this site is accurate, current and otherwise adequate in all respects. Queen stown Lakes District Council does not accept any responsibility for content and shall not be responsible for, and excludes all liability, with relation to any claims whatsoever arising from the use of this site and data held within.



0 5 10 km
L 1 1 Map produced by Queenstown Lakes District Council's GIS viewer



Responsible Camping Zones- Wanaka



The information provided on this map is intended to be general information only. While considerable effort has been made to ensure that the information provided on this site is accurate, current and otherwise adequate in all respects. Queen stown Lakes District Council does not accept any responsibility for content and shall not be responsible for, and excludes all liability, with relation to any daims whatsoever arising from the use of this site and data held within.



8 km